Merritt Reservoir Brushing Project Update

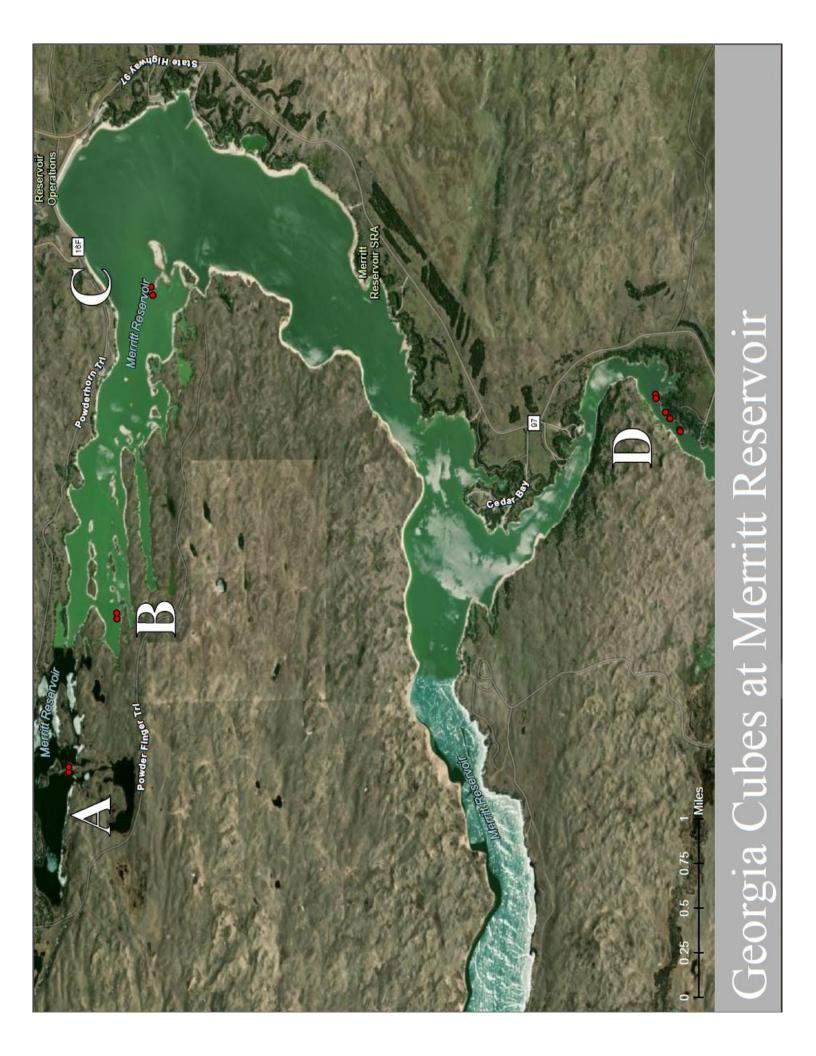
Zachary Brashears, Joe Rydell


Northwest District, Fisheries Division

Nebraska Game and Parks Commission


In August/September of 2020, biologists and temporary staff as part of an Aquatic Habitat Project placed Georgia Cubes at Merritt Reservoir. Below is an overview of the project, including photos, map locations of the structures, and GIS coordinates for their placement. (Please note that the structure coordinates are approximate and serve as general guides, as the structure may shift.)









itt Reserv Georgia Cube Location A - Merr



Georgia Cube Location B - Merritt Reservoir



Merritt Reservoir Georgia Cube Location C -



tt Reservon Georgia Cube Location D - Merr

Georgia Cubes	Lat	Long
1	42.63262	-100.91816
1	42.63262	-100.91774
1	42.62872	-100.90574
1	42.62874	-100.90528
1	42.62582	-100.87955
1	42.62596	-100.87889
1	42.62642	-100.87939
1	42.62649	-100.87872
1	42.58513	-100.88758
1	42.5851	-100.8879
1	42.58432	-100.88903
1	42.58396	-100.88953
1	42.58318	-100.89043
1	42.58313	-100.89058